

AQUIND Limited

AQUIND INTERCONNECTOR

Consultation Report – Appendix 1.3B Letter to Properties and Distribution List Regarding Ground Investigation Works

The Planning Act 2008

The Infrastructure Planning (Applications: Prescribed Forms and Procedure) Regulations 2009 – Regulation 5(2)(q)

Document Ref: 5.1.3B PINS Ref.: EN020022



AQUIND Limited

AQUIND INTERCONNECTOR

Consultation Report – Appendix 1.3B Letter to Properties and Distribution List Regarding Ground Investigation Works

PINS REF.: EN020022 DOCUMENT: 5.1.3B

DATE: 14 NOVEMBER 2019

WSP WSP House 70 Chancery Lane London WC2A 1AF +44 20 7314 5000 www.wsp.com



Infoline: 01962 893 869 Email: aquindconsultation@becg.com Website: www.aquindconsultation.co.uk Freepost: AQUIND CONSULTATION

The Occupier 2 Fort Cumberland Road Southsea PO4 9LQ

3 August 2018

Ground investigations works at land at Fort Cumberland Road to inform cable route for AQUIND Interconnector

Dear Resident,

From Monday 6th August 2018 a programme of ground investigation (GI) works will commence at locations in Portsmouth in order to consider the potential for variations to the proposed underground cable route of AQUIND Interconnector - any proposed route would be subject to planning and agreement with the council and landowners.

As some of these works are taking place in your local area, we wanted to get in touch to provide you with more information and details of how you can contact AQUIND's community engagement team with any questions.

The full package of GI works is scheduled to begin on Monday 6th August 2018 and will take place on a rolling basis in Portsmouth over a period of 6 to 8 weeks. However, work at individual locations will typically last for a maximum of two to three days and in many cases will be completed within a few hours only.

As part of the programme of works, ground investigations will be taking place at land at Fort Cumberland Road. These will involve boreholes which are a common method of ground investigation and involve drilling into the ground to collect underground samples for testing. A typical borehole usually takes between two to three days to complete, depending on depth and ground conditions. Drilling will only take place during working hours (8am to 6pm) and noise levels will not exceed safe legal limits.

The precise timing of works at this location is dependent on the programme schedule and other variables.

The ground investigation locations have been specifically chosen to minimise any impact on residents, businesses and the highway network - AQUIND has been working closely with Portsmouth City Council to schedule the works accordingly. Affected landowners have been contacted in advance of the works taking place.

The purpose of the ground investigations is to consider the potential for variations to the proposed underground cable route of AQUIND Interconnector in order to minimise impacts on local residents, businesses and the highway network. This approach responds directly to the feedback received from AQUIND's Public Consultation Events held in January 2018.

If you have any questions relating to the planned works you can contact AQUIND's community engagement team via freephone on **01962 893869** or via email at **aquindconsultation@becg.com**.

Further information about AQUIND Interconnector is available at www.aquindconsultation.co.uk.

Yours faithfully,

The AQUIND Community Engagement Team



Infoline: 01962 893 869 Email: aquindconsultation@becg.com Website: www.aquindconsultation.co.uk Freepost: AQUIND CONSULTATION

The Occupier 15 Farlington Avenue Cosham Portsmouth PO6 1DF

3 August 2018

Ground investigations works at land at Farlington Avenue to inform cable route for AQUIND Interconnector

Dear Resident,

From Monday 6th August 2018 a programme of ground investigation (GI) works will commence at locations in Portsmouth in order to consider the potential for variations to the proposed underground cable route of AQUIND Interconnector - any proposed route would be subject to planning and agreement with the council and landowners.

As some of these works are taking place in your local area, we wanted to get in touch to provide you with more information and details of how you can contact AQUIND's community engagement team with any questions.

The full package of GI works is scheduled to begin on Monday 6th August 2018 and will take place on a rolling basis in Portsmouth over a period of 6 to 8 weeks. However, work at individual locations will typically last for a maximum of two to three days and in many cases will be completed within a few hours only.

As part of the programme of works, ground investigations will be taking place at land at Farlington Avenue. These will involve:

• Window samples which involve collecting underground samples and are usually used for shallow depth sampling. Window samples can be completed in just a few hours with little noise disturbance.

The precise timing of works at this location is dependent on the programme schedule and other variables.

The ground investigation locations have been specifically chosen to minimise any impact on residents, businesses and the highway network - AQUIND has been working closely with Portsmouth City Council to schedule the works accordingly. Affected landowners have been contacted in advance of the works taking place.


The purpose of the ground investigations is to consider the potential for variations to the proposed underground cable route of AQUIND Interconnector in order to minimise impacts on local residents, businesses and the highway network. This approach responds directly to the feedback received from AQUIND's Public Consultation Events held in January 2018.

If you have any questions relating to the planned works you can contact AQUIND's community engagement team via freephone on **01962 893869** or via email at **aquindconsultation@becg.com**.

Further information about AQUIND Interconnector is available at www.aquindconsultation.co.uk.

Yours faithfully,

The AQUIND Community Engagement Team



```
BH-19
```



23 BLAKESLEY LANE, ANCHORAGE PARK, PORTSMOUTH PO3 5UG 24 BLAKESLEY LANE, ANCHORAGE PARK, PORTSMOUTH PO3 5UG 25 BLAKESLEY LANE, ANCHORAGE PARK, PORTSMOUTH PO3 5UG 26 BLAKESLEY LANE, ANCHORAGE PARK, PORTSMOUTH PO3 5UG 27 BLAKESLEY LANE, ANCHORAGE PARK, PORTSMOUTH PO3 5UG 28 BLAKESLEY LANE, ANCHORAGE PARK, PORTSMOUTH PO3 5UG 29 BLAKESLEY LANE, ANCHORAGE PARK, PORTSMOUTH PO3 5UG

```
WS-52
```

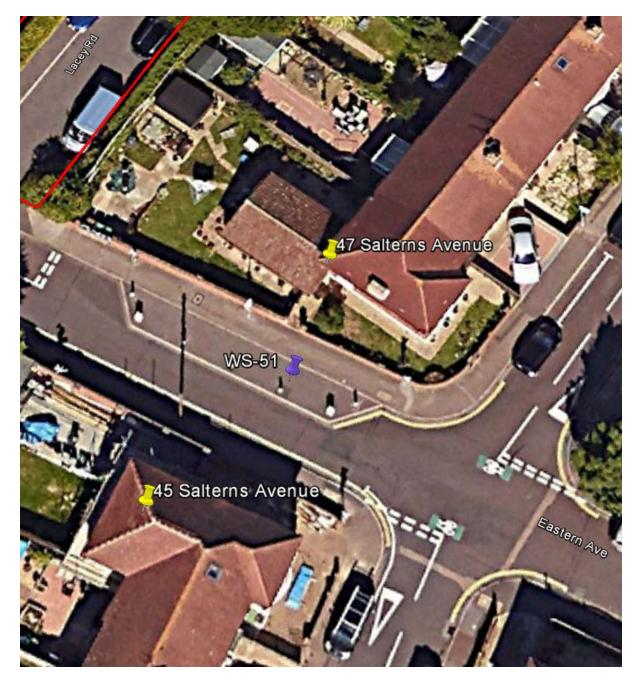


TUDOR SAILING CLUB, EASTERN ROAD, PORTSMOUTH, PO3 5LY.

WS-19



EASTERN ROAD SERVICE STATION, EASTERN ROAD, PORTSMOUTH, PO3 6QB



45 SALTERNS AVENUE, SOUTHSEA, PO4 8QH 47 SALTERNS AVENUE, SOUTHSEA, PO4 8QJ

```
WS-44
```




111D LOCKSWAY ROAD, SOUTHSEA PO4 8LF



148 LOCKSWAY ROAD, SOUTHSEA PO4 8LE 1 IRONBRIDGE LANE, SOUTHSEA PO4 8LZ 146 LOCKSWAY ROAD, SOUTHSEA PO4 8LE 1 MORGAN ROAD, SOUTHSEA PO4 8JS 3 MORGAN ROAD, SOUTHSEA PO4 8JS

```
WS-42
```



33 MORGAN ROAD, SOUTHSEA PO4 8JS 35 MORGAN ROAD, SOUTHSEA PO4 8JS 37 MORGAN ROAD, SOUTHSEA PO4 8JS 39 MORGAN ROAD, SOUTHSEA PO4 8JS

1 TOWPATH MEAD, IRONBRIDGE LANE, SOUTHSEA PO4 8ND 2 TOWPATH MEAD, IRONBRIDGE LANE, SOUTHSEA PO4 8ND 3 TOWPATH MEAD, IRONBRIDGE LANE, SOUTHSEA PO4 8ND 4 TOWPATH MEAD, IRONBRIDGE LANE, SOUTHSEA PO4 8ND




30 MAURICE ROAD, SOUTHSEA PO4 8HH 31 MAURICE ROAD, SOUTHSEA PO4 8HH 32 MAURICE ROAD, SOUTHSEA PO4 8HH

12 TIDEWAY GARDENS, SOUTHSEA PO4 8HY 14 TIDEWAY GARDENS, SOUTHSEA PO4 8HY 16 TIDEWAY GARDENS, SOUTHSEA PO4 8HY

```
WS-41
```



21 TIDEWAY GARDENS, SOUTHSEA PO4 8HY 23 TIDEWAY GARDENS, SOUTHSEA PO4 8HY 18 TIDEWAY GARDENS, SOUTHSEA PO4 8HY 20 TIDEWAY GARDENS, SOUTHSEA PO4 8HY 22 TIDEWAY GARDENS, SOUTHSEA PO4 8HY 24 TIDEWAY GARDENS, SOUTHSEA PO4 8HY 26 TIDEWAY GARDENS, SOUTHSEA PO4 8HY 28 TIDEWAY GARDENS, SOUTHSEA PO4 8HY BH-23



2 FORT CUMBERLAND ROAD, SOUTHSEA PO4 9LQ 2a FORT CUMBERLAND ROAD, SOUTHSEA PO4 9LQ 4 FORT CUMBERLAND ROAD, SOUTHSEA PO4 9LQ 4a FORT CUMBERLAND ROAD, SOUTHSEA PO4 9LQ 6 FORT CUMBERLAND ROAD, SOUTHSEA PO4 9LQ 6a FORT CUMBERLAND ROAD, SOUTHSEA PO4 9LQ 10a FORT CUMBERLAND ROAD, SOUTHSEA PO4 9LQ 12a FORT CUMBERLAND ROAD, SOUTHSEA PO4 9LQ 14a FORT CUMBERLAND ROAD, SOUTHSEA PO4 9LQ 14a FORT CUMBERLAND ROAD, SOUTHSEA PO4 9LQ 16a FORT CUMBERLAND ROAD, SOUTHSEA PO4 9LQ 16a FORT CUMBERLAND ROAD, SOUTHSEA PO4 9LQ 16a FORT CUMBERLAND ROAD, SOUTHSEA PO4 9LQ 16 FORT CUMBERLAND ROAD, SOUTHSEA PO4 9LQ 16 FORT CUMBERLAND ROAD, SOUTHSEA PO4 9LQ 18 FORT CUMBERLAND ROAD, SOUTHSEA PO4 9LQ



Infoline: 01962 893 869 Email: aquindconsultation@becg.com Website: www.aquindconsultation.co.uk Freepost: AQUIND CONSULTATION

3 August 2018

Ground investigations works to inform cable route for AQUIND Interconnector

Dear Councillor,

From Monday 6th August 2018 a programme of ground investigation (GI) works will commence at locations in Portsmouth in order to consider the potential for variations to the proposed underground cable route of AQUIND Interconnector - any proposed route would be subject to planning and agreement with the council and landowners.

As some of these works are taking place in the ward you represent, we wanted to get in touch to provide you with more information and details of how you can contact AQUIND's community engagement team with any questions.

For your reference, the enclosed letter has been sent to residents in your ward that we have identified as being potentially affected by the works.

Please also find enclosed a press release issued by AQUIND, which provides further background on the programme of ground investigations.

If you have any questions relating to the planned works you can contact AQUIND's community engagement team via freephone on **01962 893869** or via email at **aquindconsultation@becg.com**.

Further information about AQUIND Interconnector is available at www.aquindconsultation.co.uk.

Yours sincerely,

The AQUIND Community Engagement Team

